Year 7 – Intro to Geography & Map Skills



Geography is the study of the earth's landscapes, peoples, places and environments. It is, quite simply, about the world in which we live and how we are all connected through processes.

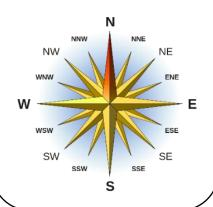
What should I already know?

- Name and locate the world's seven continents and five oceans.
- Name and locate the four countries of the United Kingdom, the four capital cities and counties.
- Understand geographical similarities and differences of urban and physical areas

Key	Vocabu	lary and	Definitions
-----	--------	----------	--------------------

Human	A study of the people, work,	
	lifestyles and settlements.	
Physical	A study of the natural	
Tilysical	features of the earth.	
	A study of the ways the	
Environmental	earth's environment is	
	affected by humans.	
	Meeting our needs of the	
Sustainable	planet, without harming it	
	for others in the future.	

Compass Directions



Urban = City/Town



Rural = Countryside

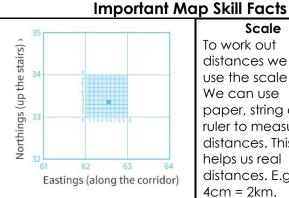
Grid References

GRs help us find places on a map. Remember to always go along the corridor and then up the stairs.

EG: 4-figure GR for the blue square would be would be in 62 33 and the 6-figure is 625 333.

Contours

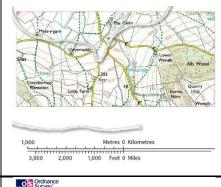
Contours show us the height of the land; how steep or flat land is. If the lines are closer together it is steep land, if they are further apart it is flatter.



Scale

To work out distances we can use the scale bar. We can use paper, string or a ruler to measure distances. This helps us real distances. E.g. 4cm = 2km.

Map Key The key that you find on OS Maps is like a menu and tells us what each symbol represents - "a key unlocks the maps information."





United Kingdom



Map of Europe



Important Map Skill Facts

- Leicester is located in the East Midlands of the United Kingdom. The UK is part of the continent of Europe in the Northern Hemisphere.
- Continents can be measured in terms of land mass and the size of the population.

British Isles	United Kingdom	Great Britain
Is made up all the land mass in the	Is made up of England,	Is made up of
map to the left: England, Scotland,	Scotland, Wales, Northern	England, Scotland
Wales, Northern Ireland & Republic	Ireland.	and Wales.
of Ireland.		

World Map – Continents and Oceans

