# Year 7 – Intro to Geography & Map Skills



Geography is the study of the earth's landscapes, peoples, places and environments. It is, quite simply, about the world in which we live and how we are all connected through processes.

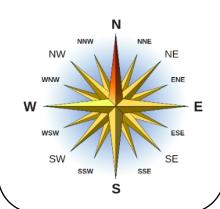
## What should I already know?

- Name and locate the world's seven continents and five oceans.
- Name and locate the four countries of the United Kingdom, the four capital cities and counties.
- Understand geographical similarities and differences of urban and physical areas

Key Vocabulary o	and Definitions
------------------	-----------------

Human	A study of the people, work,	
	lifestyles and settlements.	
Physical	A study of the natural	
	features of the earth.	
Environmental	A study of the ways the	
	earth's environment is	
	affected by humans.	
Sustainable	Meeting our needs of the	
	planet, without harming it	
	for others in the future.	

## **Compass Directions**



# Urban = Rural = City/Town Countryside

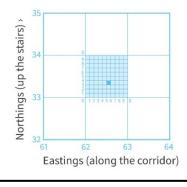
#### **Grid References**

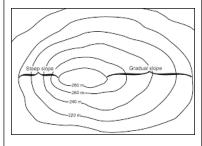
GRs help us find places on a map. Remember to always go along the corridor and then up the stairs.

EG: 4-figure GR for the blue square would be would be in 62 33 and the 6-figure is 625 333.

#### Contours

Contours show us the height of the land; how steep or flat land is. If the lines are closer together it is steep land, if they are further apart it is flatter.



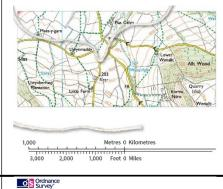



### Scale

**Important Map Skill Facts** 

To work out distances we can use the scale bar. We can use paper, string or a ruler to measure distances. This helps us real distances. E.g. 4cm = 2km.

Map Key
The key that you
find on OS Maps is
like a menu and
tells us what each
symbol represents
– "a key unlocks
the maps
information."





# **United Kingdom**



# Map of Europe



## **Important Map Skill Facts**

- Leicester is located in the East Midlands of the United Kingdom. The UK is part of the continent of Europe in the Northern Hemisphere.
- Continents can be measured in terms of land mass and the size of the population.

British Isles	United Kingdom	Great Britain
Is made up all the land mass in the	Is made up of England,	Is made up of
map to the left: England, Scotland,	Scotland, Wales, Northern	England, Scotland
Wales, Northern Ireland & Republic	Ireland.	and Wales.
of Ireland.		

